

Esri Mining Webinar Series

Building a Web Mapping Platform



Peter J Will

Global Business Development

Natural Resources at Esri



Matt Ballard
Solution Engineer
Natural Resources at Esri



Rachel Micander

GIS Analyst/Cartographer - Geologist

Nevada Bureau of Mines and Geology



Lucia M Patterson

GIS Specialist - Geologist

Nevada Division of Minerals

Esri Mining User Group (MUG)

Mission

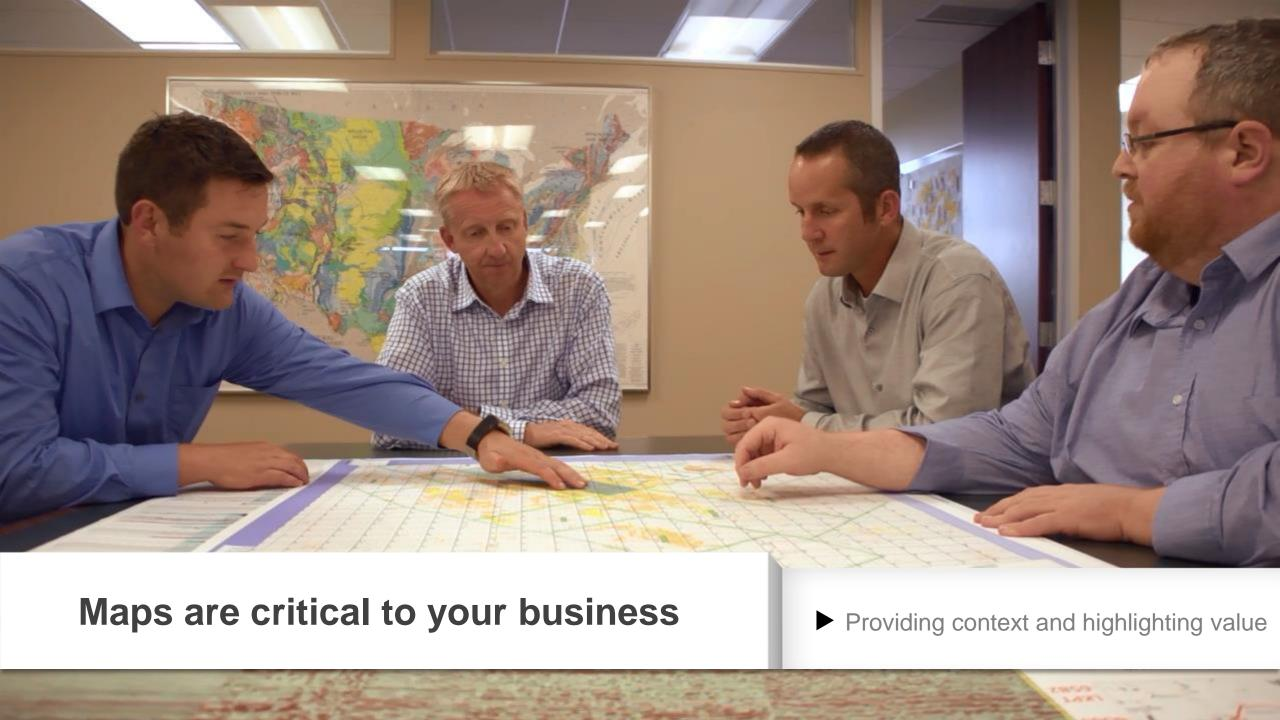
- Serve as a professional community of geospatial professionals in the mining industry
- Gather business needs from the mining community to prioritize Esri development efforts
- Coordinate seminars and networking events at major mining conferences and the Esri UC
- Facilitate webinars with Esri, mining user community, and the Esri Partner Network

About

- In existence for more than 11 years
- > 2000 members, membership managed through LinkedIn (esriurl.com/MUGLinkedIn)








People Use Maps at Work

But confusion results when maps are **not** generated from your authoritative information





Leveraging existing methods do not scale.

How Does Web GIS Help?

GIS Professionals

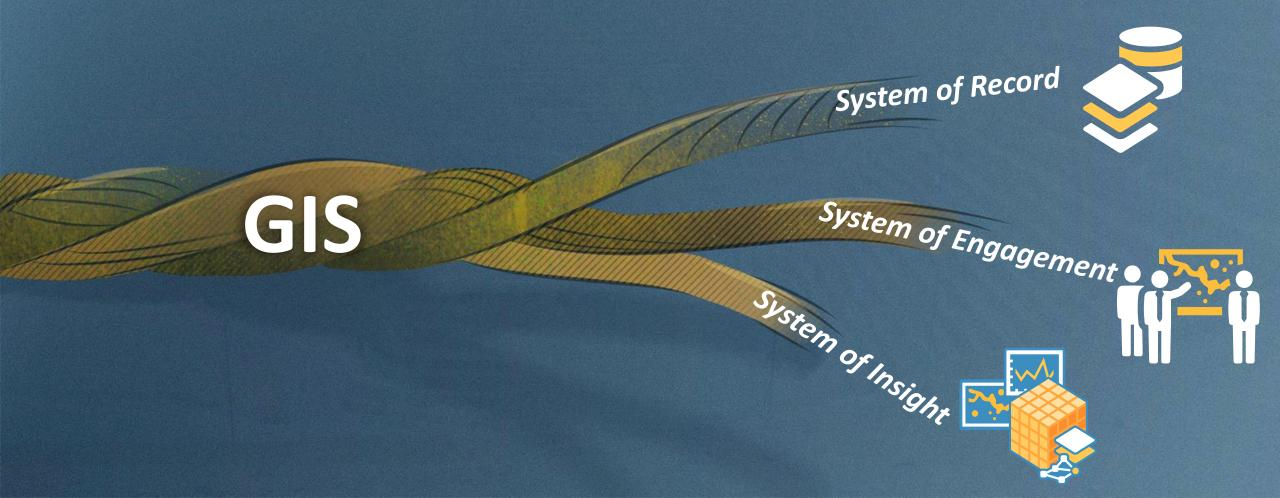
- Curate Content
- Author Web Maps
- Configure and Develop Applications





Web GIS Weaves Together...

...Three Essential Systems



Develop the Atlas of Your Organization

Mapping all aspects of your business

Risk Assessment



Safety Investor **Facility Asset Tracking** Relations Management Greenfield **Exploration Employee Safety** Field Field **Analytics Operations** Sampling Land Management **Environmental** Science & **Tailing Monitoring** Technology **Operations** Competitive **Analysis** Well **Haul Roads** Monitoring Big Infrastructure Data Wetlands Restoration **Asset** Management

Health &

Boundaries

Mine Models

ArcGIS Common Patterns of Use

Mapping & Visualization



Understand locations and relationships with maps and visual representations

Data Management



Collect, organize, and maintain accurate locations and details about assets and resources

Field Mobility



Manage and enable a mobile workforce to collect and access information in the field

Monitoring



Track, manage, and monitor assets and resources in real-time

Analytics



Discover, quantify, and predict trends and patterns to improve outcomes

Design & Planning



Evaluate alternative solutions and create optimal designs

Decision Support



Gain situational awareness, and enable information-driven decision making

Constituent Engagement



Communicate and collaborate with citizens and external communities of interest

Sharing & Collaboration



Empower everyone to easily discover, use, make, and share geographic information





Exploration

- Satellite Imagery
- Paleo-mapping
- Soil Sampling
- Rock Sampling
- Drill Program
 Planning
- Geologic Mapping
- Target
 Identification



Feasibility Assessment & Permitting

- Permitting
- Environmental feasibility
- Surveying
- TenementManagement



Operations

- Mine Planning & Design
- Digital Twin
- Mine Wall Safety
- Heap Leach
 Modelling
- Blast hole mapping
- Pit Mapping
- Ore modelling



Logistics & Sales

- Supply Chain Mapping
- Market Analysis
- InventoryManagement



HSE & Compliance

- Tailing Dam Inspections
- Monitoring Wells
- SPCC Inspections
- Drill regulatory inspections
- Field personnel monitoring



Reclamation

- Invasive Species
 Monitoring
- Top Soil cover
 Monitoring
- Reseeding Analysis
- EndangeredSpecies Mapping



External Communication

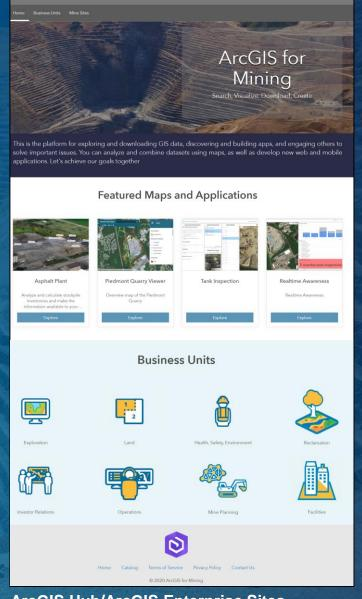
- Investor Relations
- Community
 Engagement
- Corporate website map
- ESG
- Social Responsibility



Central Geospatial Portal





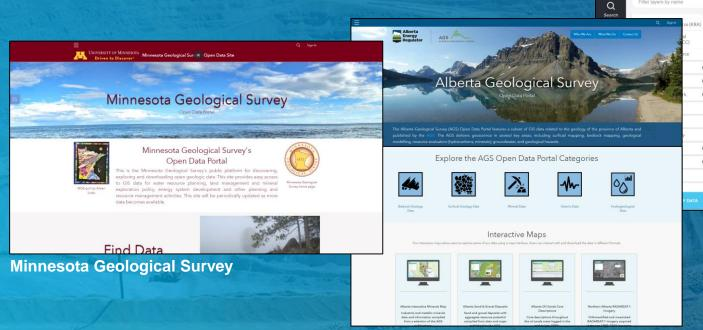


ArcGIS for Mining

ArcGIS Hub/ArcGIS Enterprise Sites

Open Data in Mining and Geology

- Data discovery platform with readily consumable map services
- Democratizing data access
- Leveraging ArcGIS technology



Peru INGEMMET Geoportal

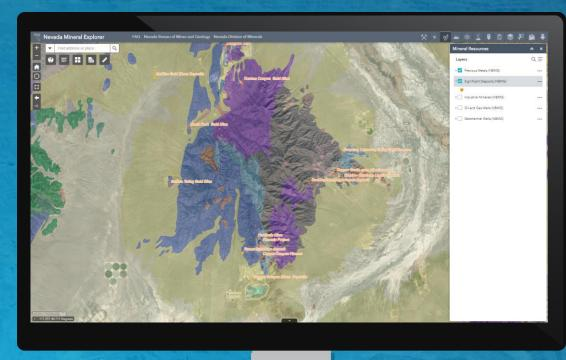




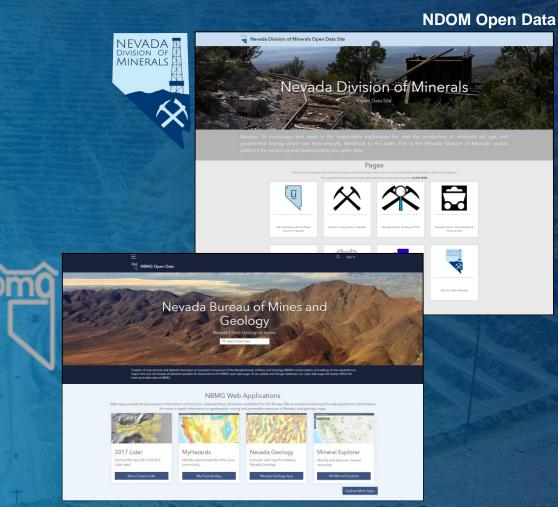
Queensland Government GeoResGlobe

Alberta Geological Survey

Nevada Open Data Initiatives and the Nevada Mineral Explorer



Nevada Mineral Explorer



NBMG Open Data



Thank you! Questions?



More Questions?

Contact us!

- Contact Info:
 - Peter Will: pwill@esri.com
 - Matt Ballard: mballard@esri.com
 - Rachel Micander: rmicander@unr.edu
 - Lucia Patterson: lmpatterson@minerals.nv.gov
- Esri UC: esriurl.com/uc
- Join the MUG on LinkedIn: esriurl.com/MUGLinkedIn
- Esri Mining GeoNet Forum: <u>esriurl.com/MiningGeoNet</u>
- Previous webinars are available here: esriurl.com/MiningWebinars

